# AHASSEE TALLAHASSEE-LEON COUNTY PLANNING DEPARTMENT



May 30, 2017

Mr. Ray Eubanks Plan Processing Administrator State Land Planning Agency - Department of Economic Opportunity Caldwell Building 107 East Madison - MSC 160 Tallahassee, Florida 32399

Re: Adopted Comprehensive Plan Amendments Package (17-1ESR)

Dear Mr. Eubanks:

The Tallahassee-Leon County Planning Department hereby submits the adopted amendments for the 2017 Comprehensive Plan Amendment Cycle for the City of Tallahassee and Leon County, amending the joint Tallahassee-Leon County 2030 Comprehensive Plan. These amendments are submitted pursuant to the Joint City-County Commission adoption public hearing on May 23, 2017.

As transmitted to the State Land Planning Agency and review agencies, the adopted amendments package includes two large-scale map amendments and three small scale amendments. The Tallahassee City Commission and Leon County Board of County Commissioners adopted the Comprehensive Plan amendments as transmitted to the State Land Planning Agency. No additional changes were made in the adopted amendments that the Department of Economic Opportunity did not previously review. Concurrency has not been rescinded for any amendment.

Enclosed are the following ordinances adopting the comprehensive plan amendments:

- City of Tallahassee Ordinance 17-O-18 adopted May 23, 2016
- Leon County Ordinance No. 17-07 adopted May 24, 2016

The appropriate review agencies are copied on this letter and provided with a complete adopted amendments package in Portable Document Format (PDF).

If you have any questions concerning the proposed amendments, please contact Artie White at (850) 891-6400; 300 South Adams Street, Tallahassee, FL 32301; FAX: (850) 891-6404; e-mail artie.white@talgov.com

Sincerel Cherie Bryant, AICF

Planning Manager Tallahassee-Leon County Planning Department





cc:

Department of Agriculture and Consumer Services (w/attachments) Department of Education (w/attachments) Department of Environmental Protection (w/attachments) Department of State (w/attachments) Florida Fish and Wildlife Conservation Commission (w/attachments) Department of Transportation, District Three (w/attachments) Apalachee Regional Planning Council (w/attachments) Northwest Florida Water Management District (w/attachments)

Jessica Icerman (w/o attachments) Lou Norvell (w/o attachments)

## MATRIX FOR 2017 CYCLE AMENDMENTS

			drawn)			
Item #	Amendment To:	Nature of Proposed Amendment	Planning Staff Recommendation	LPA Recommendation	Commission Position	Status
PCM201701	FUTURE LAND USE MAP Southside Pit	From: Urban Residential-2 and Residential Preservation To: Suburban 77.9 acres	AM – Modify	D	A	Adopted May 23, 2017
PCM201702	FUTURE LAND USE MAP Killearn Country Club	From: Recreation/Open Space To: Urban Residential and Residential Preservation 40.9 acres	AM - Expand	D	AM – Modify and Expand	Adopted May 23, 2017
PCM201703	FUTURE LAND USE MAP Arrowhead Drive	From: Government Operational To: Urban Fringe with Residential Preservation Overlay & Residential Preservation 2.05 acres	Α	А	A	Adopted May 23, 2017
PCM201704	FUTURE LAND USE MAP City of Tallahassee Electric	From: Urban Residential-2 To: Government Operational 1.68 acres	A	Α	A	Adopted May 23, 2017
PCM201705	FUTURE LAND USE MAP Amelia Circle	From: Residential Preservation To: Suburban 2.59 acres	D	D	D	NA
PCM201706	FUTURE LAND USE MAP WITHDRAWN Parks, Recreation, and Neighborhood Affairs (PRNA) Administrative Offices	From: Recreation/Open Space To: Central Urban 11.23 acres	A	Ð	NA	NA
PCM201707	FUTURE LAND USE MAP Thomas Park Subdivision	From: Urban Residential-2 To: Suburban 1.02 acres	A	Α	A	Adopted May 23, 2017
PCM201708	FUTURE LAND USE MAP Old Willis Dairy	From: Residential Preservation To: Suburban 3.4 acres	A	Α	AM	Continued to September 27, 2017 Public Hearing

### Adoption Amendment Package 17-1ESR

### **Adopted Map and Text Amendments**

See attached.

### A copy of any data and analyses the local government deems appropriate:

No additional data and analysis. The local government is relying on previously submitted data and analysis.

### **Copies of executed ordinances**

See attached.

List of additional changes made in the adopted amendment that the Department of Economic Opportunity did not previously review:

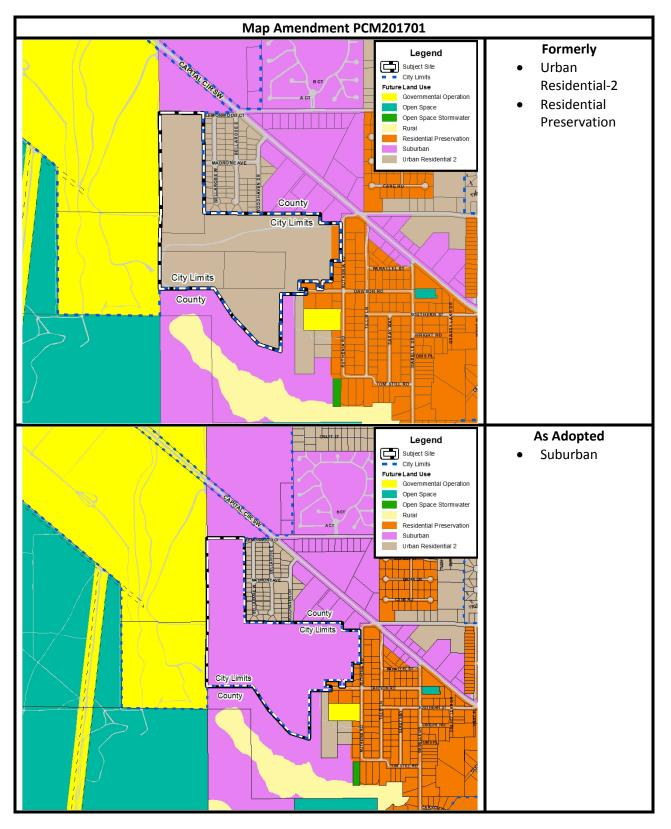
None.

List of findings of the local governing body, if any, that were not included in the ordinance and which provided the basis of the adoption or determination not to adopt the proposed amendment:

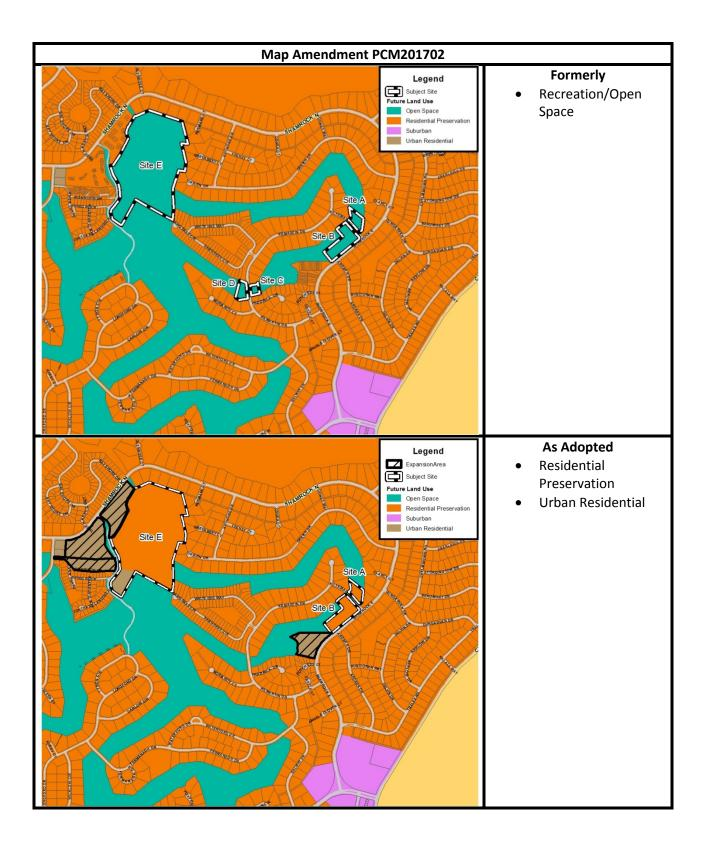
None.

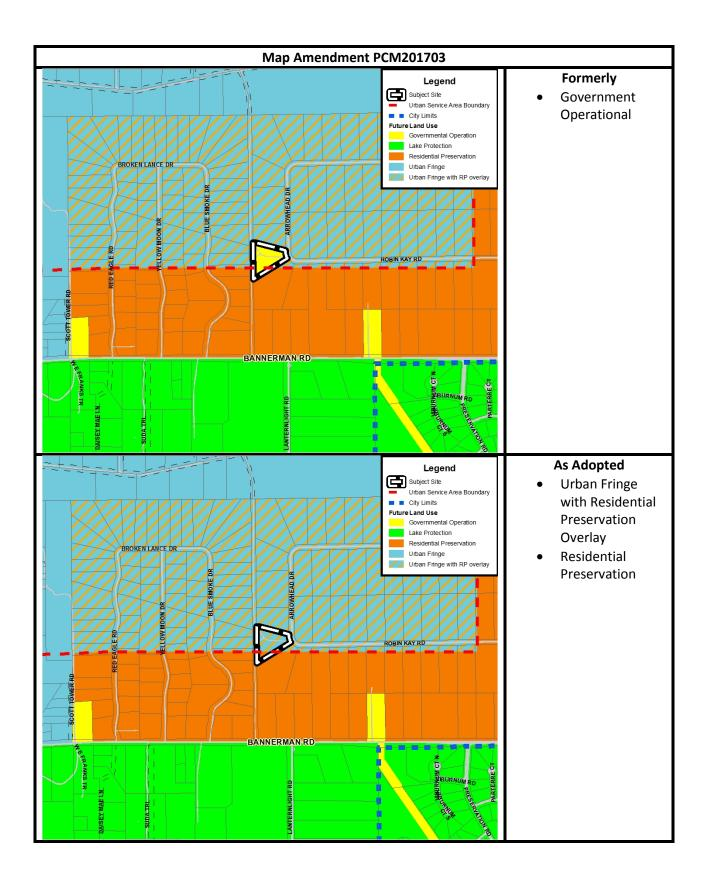
Statement indicating the relationship of the additional changes not previously reviewed by the Department of Economic Opportunity in response to the comment letter from the Department of Economic Opportunity:

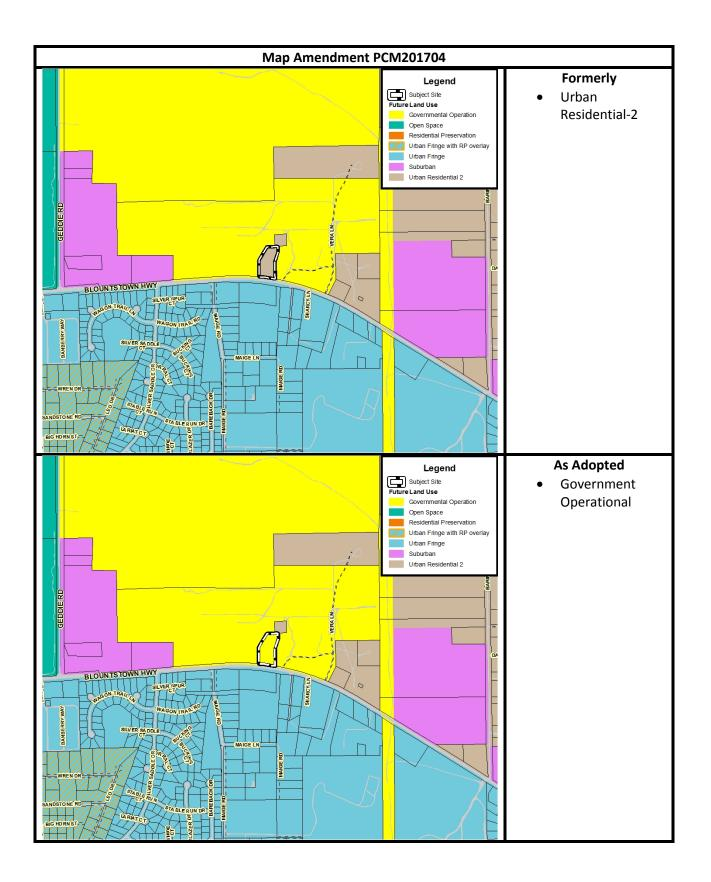
Not applicable.

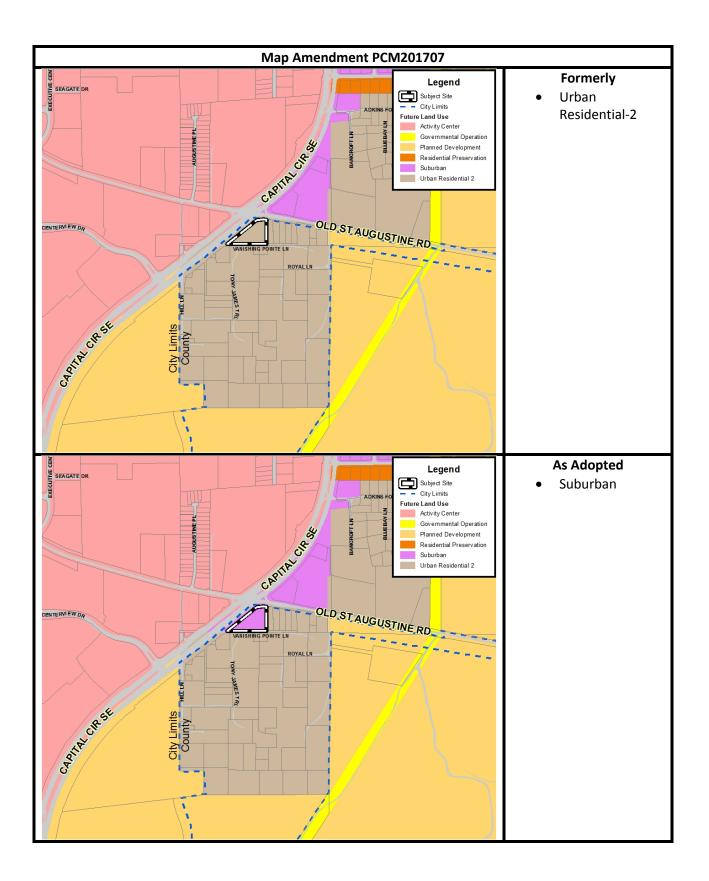


### Adopted Amendments (17-1ESR)









1	ORDINANCE NO. 17-O-18
2 3 4	AN ORDINANCE OF THE CITY OF TALLAHASSEE ADOPTING AMENDMENTS TO THE 2030 TALLAHASSEE/LEON COUNTY COMPREHENSIVE PLAN: PROVIDING FOR SEVERABLE ITY
567	COMPREHENSIVE PLAN; PROVIDING FOR SEVERABILITY AND CONFLICTS; AND PROVIDING AN EFFECTIVE DATE
7 8	WHEREAS, Chapters 163 and 166, Florida Statutes, empower the City
9	Commission of the City of Tallahassee to prepare and enforce comprehensive plans for
10	the development of the City; and,
11	WHEREAS, Sections 163.3161 through 163.3215, Florida Statutes, the
12	Community Planning Act, empower and require the City Commission of the City of
13	Tallahassee to (a) plan for the City's future development and growth; (b) adopt and
14	amend comprehensive plans, or elements or portions thereof, to guide the future growth
15	and development of the City; (c) implement adopted or amended comprehensive plans by
16	the adoption of appropriate land development regulations; and (d) establish, support, and
17	maintain administrative instruments and procedures to carry out the provisions and
18	purposes of the Act; and,
19	WHEREAS, pursuant to Section 163.3184, Florida Statutes, the City Commission
20	of the City of Tallahassee has held several public work sessions, public meetings and
21	several public hearings with due public notice having been provided, on these
22	amendments to the Comprehensive Plan; and,
23	WHEREAS, on April 4, 2017, pursuant to Section 163.3184, Florida Statutes, the
24	City Commission of the City of Tallahassee transmitted copies of the proposed
25	amendments of the comprehensive plan to the Department of Economic Opportunity and
26	other state and regional agencies for written comment; and,

1	WHEREAS, the City Commission of the City of Tallahassee considered all oral		
	WHEREAS, the City Commission of the City of Tallahassee considered all oral		
2	and written comments received during public hearings, including the data collection and		
3	analyses packages, the recommendations of the Local Planning Agency/Planning		
4	Commission; and,		
5	WHEREAS, in exercise of its authority, the City Commission of the City of		
6	Tallahassee has determined it necessary and desirable to adopt these amendments to the		
7	comprehensive plan to preserve and enhance present advantages; encourage the most		
8	appropriate use of land, water and resources, consistent with the public interest;		
9	overcome present handicaps; and deal effectively with future problems that may result		
10	from the use and development of land within the City of Tallahassee, and to meet all		
11	requirements of law.		
12	NOW THEREFORE, BE IT ENACTED by the People of the City of Tallahassee,		
13	Florida, as follows, that:		
14	Section 1. Purpose and Intent.		
15	This ordinance is hereby enacted to carry out the purpose and intent of, and		
16	exercise the authority set out in, Sections 163.3161 through 163.3215, Florida Statutes,		
17	the Community Planning Act.		
18	Section 2. Map Amendment.		
19	The ordinance does hereby adopt the following portion of the text attached hereto		
20	as Exhibit "A," and made a part hereof, as an amendment to the Tallahassee-Leon County		
21	2030 Comprehensive Plan, as amended, and does hereby amend "The Tallahassee-Leon		
22	County 2030 Comprehensive Plan," as amended, in accordance therewith, being an		
23	amendment to the following Plan element:		
24	Map Amendment PCM201701 which relates to the Future Land Use Map.		
25	O. Protect No. 17 O 19		

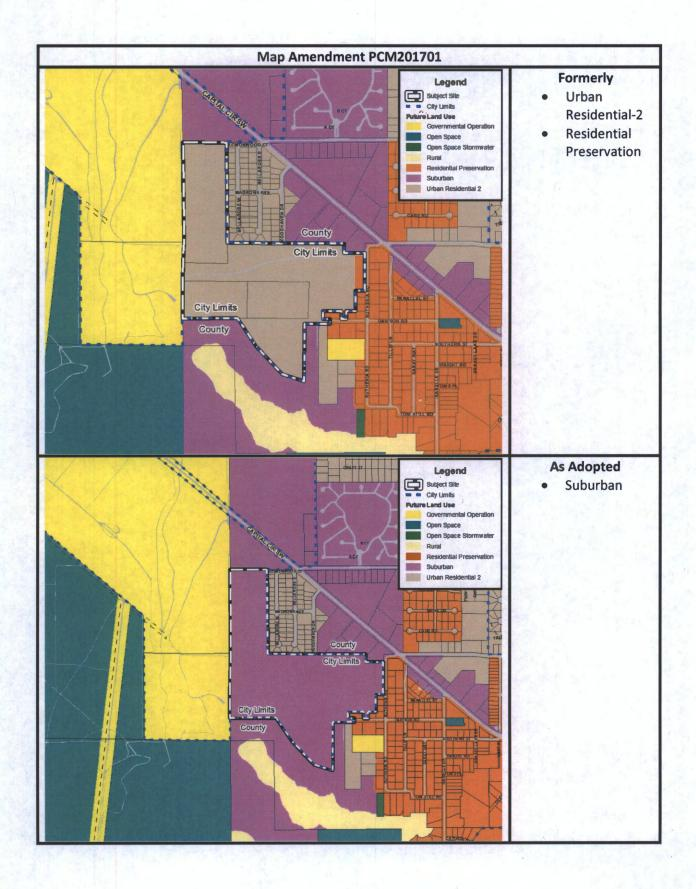
## 1 Section 3. Map Amendment.

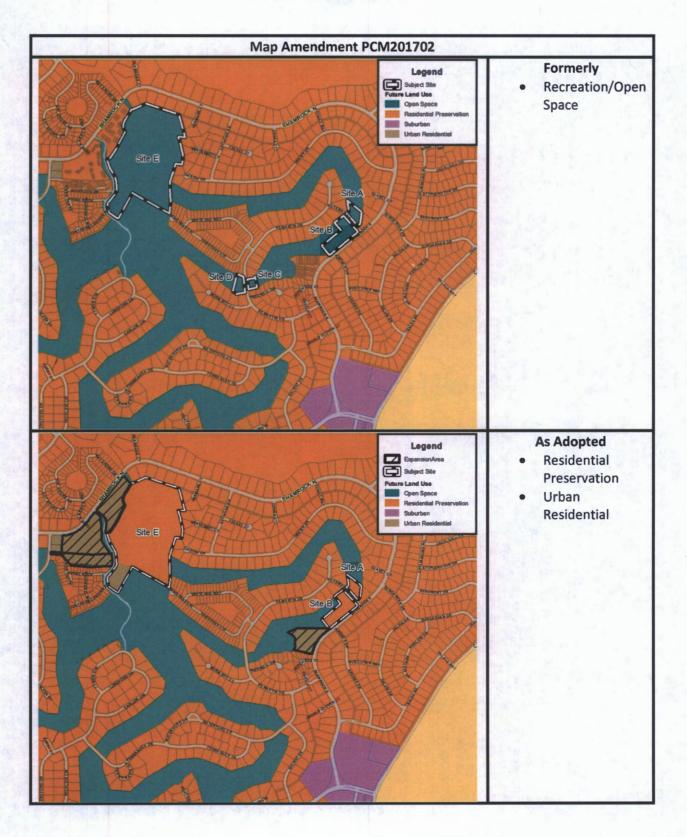
1 2	Section 3. Map Amendment. The ordinance does hereby adopt the following portion of the text attached hereto		
3	as Exhibit "A," and made a part hereof, as an amendment to the Tallahassee-Leon County		
4	2030 Comprehensive Plan, as amended, and does hereby amend "The Tallahassee-Leon		
5	County 2030 Comprehensive Plan," as amended, in accordance therewith, being an		
6	amendment to the following Plan element:		
7	Map Amendment PCM201702 which relates to the Future Land Use Map.		
8	Section 4. Map Amendment.		
9	The ordinance does hereby adopt the following portion of the text attached hereto as		
10	Exhibit "A," and made a part hereof, as an amendment to the Tallahassee-Leon County		
11	2030 Comprehensive Plan, as amended, and does hereby amend "The Tallahassee-Leon		
12	County 2030 Comprehensive Plan," as amended, in accordance therewith, being an		
13	amendment to the following Plan element:		
14	Map Amendment PCM201703 which relates to the Future Land Use Map.		
15	Section 5. Map Amendment.		
16	The ordinance does hereby adopt the following portion of the text attached hereto as		
17	Exhibit "A," and made a part hereof, as an amendment to the Tallahassee-Leon County		
18	2030 Comprehensive Plan, as amended, and does hereby amend "The Tallahassee-Leon		
19	County 2030 Comprehensive Plan," as amended, in accordance therewith, being an		
20	amendment to the following Plan element:		
21	Map Amendment PCM201704 which relates to the Future Land Use Map.		
22	Section 6. Map Amendment.		
23	The ordinance does hereby adopt the following portion of the text attached hereto as		
	Exhibit "A," and made a part hereof, as an amendment to the Tallahassee-Leon County		

1	2030 Comprehensive Plan, as amended, and does hereby amend "The Tallahassee-Leon
2	County 2030 Comprehensive Plan," as amended, in accordance therewith, being an
3	amendment to the following Plan element:
4	Map Amendment PCM201707 which relates to the Future Land Use Map.
5	Section 7. Conflict With Other Ordinances and Codes.
6	All ordinances or parts of ordinances of the Code of Ordinances of the City of
7	Tallahassee, Florida, in conflict with the provisions of this ordinance are hereby repealed
8	to the extent of such conflict.
9	Section 8. Severability.
10	If any provision or portion of this ordinance is declared by any court of competent
11	jurisdiction to be void, unconstitutional, or unenforceable, then all remaining provisions
12	and portions of this Ordinance shall remain in full force and effect.
13	Section 9. Copy on File.
14	To make the Tallahassee-Leon County 2030 Comprehensive Plan available to the
15	public, a certified copy of the enacting ordinance, as well as certified copies of the
16	Tallahassee-Leon 2030 Comprehensive Plan and these amendments thereto, shall also be
17	located in the Tallahassee-Leon County Planning Department. The Planning Director
18	shall also make copies available to the public for a reasonable publication charge.
19	Section 10. Effective Date.
20	The effective date of these Plan amendments shall be according to law and the
21	applicable statutes and regulations pertaining thereto.
22	
23	

1	Introduced in the City Commission on the 10 <sup>th</sup> day of May, 2017.		
2	Passed by the City Commission on the	23 <sup>rd</sup> day of May, 2017.	
3 4 5		CITY OF TALLAHASSEE	
6 7 8 9 10 11		By: <u>Andrew D. Gillum</u> Mayor	
12 13 14	ATTEST:	APPROVED AS TO FORM:	
15 16 17 18 19	By: James O. Cooke, IV City Treasurer-Clerk	By: <u>Lewis E. Shelley</u> City Attorney	







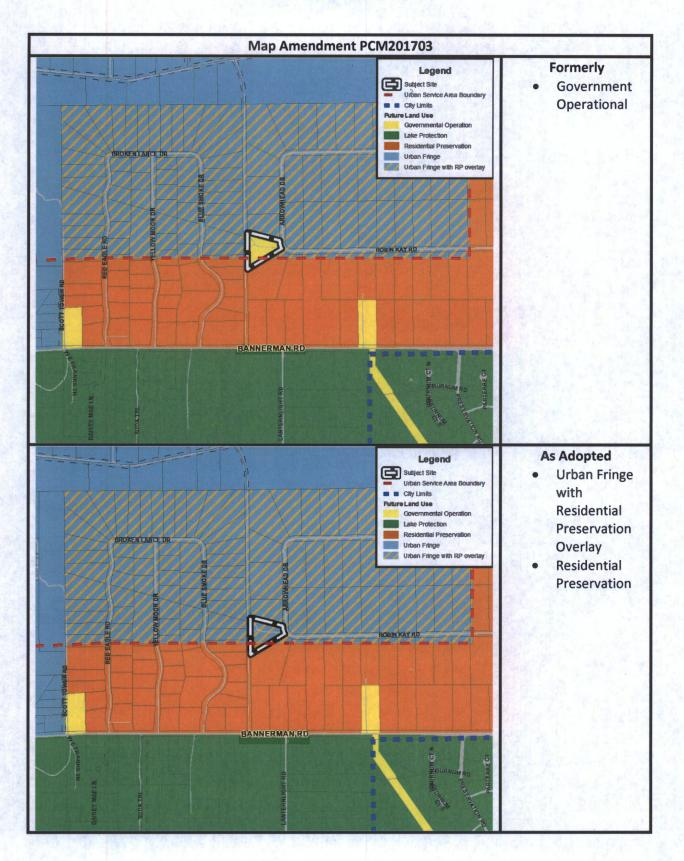
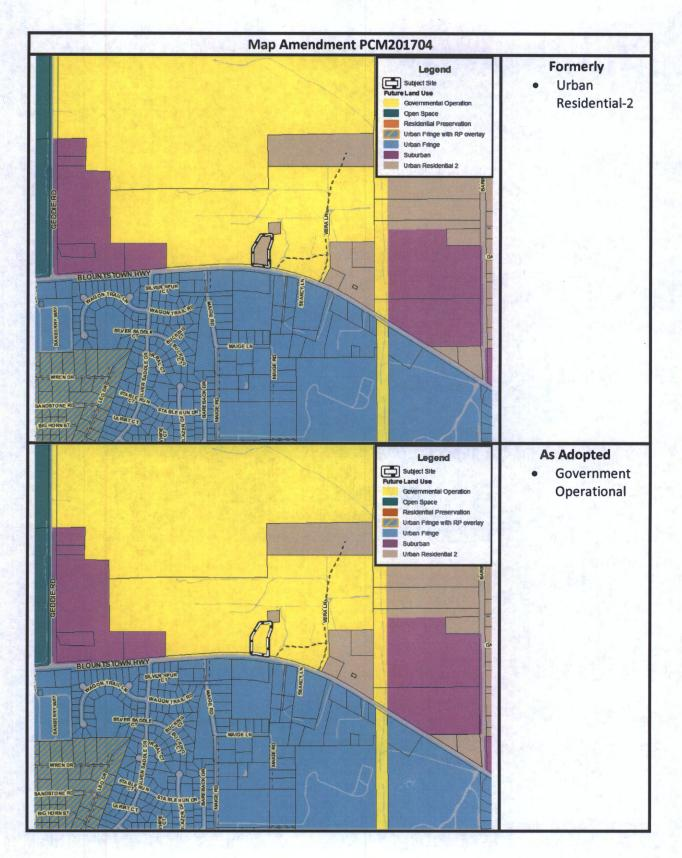
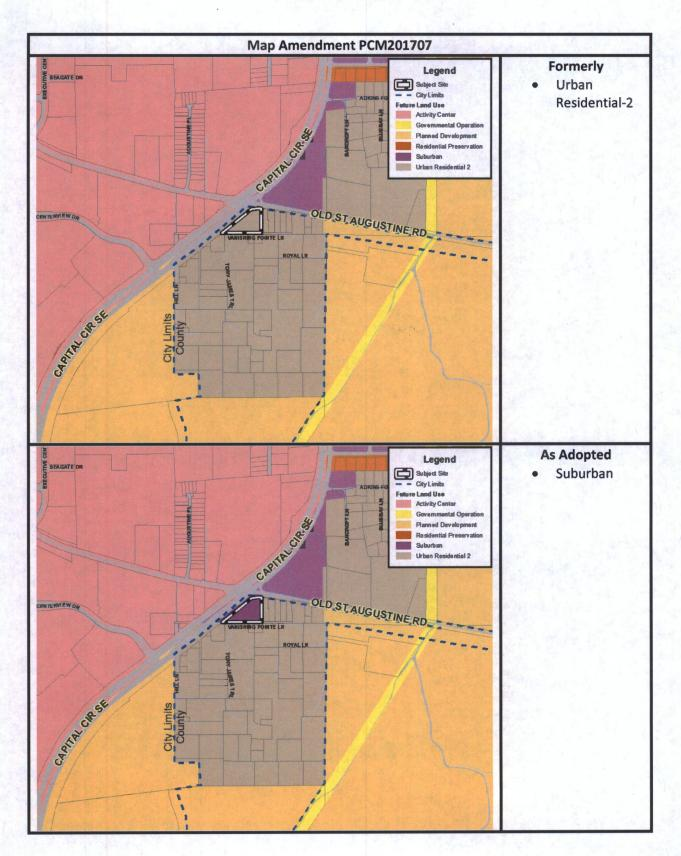


Exhibit "A" Ordinance No. 17-O-18





### ORDINANCE NO. 2017- 07

### AN ORDINANCE OF THE BOARD OF COUNTY COMMISSIONERS OF LEON COUNTY, FLORIDA, AMENDING THE 2030 TALLAHASSEE-COUNTY COMPREHENSIVE PLAN: ADOPTING LEON AMENDMENTS TO THE FUTURE LAND USE MAP; PROVIDING FOR 8 APPLICABILITY AND EFFECT; PROVIDING FOR CONFLICTS; **PROVIDING FOR SEVERABILITY; PROVIDING FOR A COPY TO BE** ON FILE WITH THE TALLAHASSEE-LEON COUNTY PLANNING DEPARTMENT; AND PROVIDING FOR AN EFFECTIVE DATE.

1

2 3

4 5

6

7

9

10

11 12 13

WHEREAS, Chapters 125 and 163, Florida Statutes, empowers the Board of County 14 Commissioners of Leon County to prepare and enforce comprehensive plans for the development 15 16 of the County; and

WHEREAS, Sections 163.3161 through 163.3215, Florida Statutes, the Community 17 Planning Act, empowers and requires the Board of County Commissioners of Leon County to (a) 18 plan for the County's future development and growth; (b) adopt and amend comprehensive 19 plans, or elements or portions thereof, to guide the future growth and development of the 20 County; (c) implement adopted or amended comprehensive plans by the adoption of appropriate 21 land development regulations; and (d) establish, support, and maintain administrative 22 instruments and procedures to carry out the provisions and purposes of the Act; and 23

WHEREAS, Ordinance 90-30 was enacted on July 16, 1990, to adopt the Tallahassee-24 Leon County 2010 Comprehensive Plan for the unincorporated area of Leon County. The City 25 of Tallahassee also adopted a plan for its municipal area by separate ordinance; and 26

WHEREAS, the horizon year for the Tallahassee-Leon County Comprehensive Plan is 27 now 2030 and the Comprehensive Plan is now known as the Tallahassee-Leon County 2030 28 29 Comprehensive Plan; and

WHEREAS, pursuant to Section 163.3184, Florida Statutes, the Board of County 30 Commissioners of Leon County has held several public work sessions, public meetings, and 31 public hearings on proposed amendments to the comprehensive plan, with due public notice 32

having been provided, to obtain public comment, and has considered all written and oral
 comments received during said work sessions, public meetings and public hearings; and

WHEREAS, pursuant to Section 163.3184, Florida Statutes, the Board of County Commissioners of Leon County transmitted copies of the proposed amendments of the comprehensive plan to the Department of Economic Opportunity as the State Land Planning Agency and other state and regional agencies for written comment; and

WHEREAS, pursuant to Section 163.3184, Florida Statutes, the Board of County
Commissioners of Leon County held a public hearing with due public notice having been
provided on these amendments to the comprehensive plan; and

WHEREAS, the Board of County Commissioners of Leon County further considered all oral and written comments received during such public hearing, including the data collection and analyses packages, the recommendations of the Tallahassee-Leon County Local Planning Agency, and the Objections, Recommendations, and Comments Report of the Department of Economic Opportunity; and

WHEREAS, in exercise of its authority, the Board of County Commissioners of Leon County has determined it necessary and desirable to adopt these amendments to the comprehensive plan to preserve and enhance present advantages; encourage the most appropriate use of land, water and resources, consistent with the public interest; overcome present handicaps; and deal effectively with future problems that may result from the use and development of land within Leon County, and to meet all requirements of law;

21 22 that: BE IT ORDAINED by the Board of County Commissioners of Leon County, Florida,

### 23 Section 1. Purpose and Intent.

This Ordinance is hereby enacted to carry out the purpose and intent of, and exercise the authority set out in the Community Planning Act, Sections 163.3161 through 163.3215, Florida Statutes, as amended.

A16-1093 I:\WpDocs\D010\P003\00048412.doc 12

### Section 2. Map Amendment.

The Ordinance does hereby adopt the following portion of the text attached hereto as Exhibit "A," and made a part hereof, as an amendment to the Tallahassee-Leon County 2030 Comprehensive Plan, as amended, and does hereby amend "The Tallahassee-Leon County 2030 Comprehensive Plan," as amended, in accordance therewith, being an amendment to the following Plan element:

8

11

Map Amendment PCM201703, which relates to the Future Land Use Map.

### 10 Section 3. Map Amendment.

12 The Ordinance does hereby adopt the following portion of the text attached hereto as 13 Exhibit "A," and made a part hereof, as an amendment to the Tallahassee-Leon County 2030 14 Comprehensive Plan, as amended, and does hereby amend "The Tallahassee-Leon County 2030 15 Comprehensive Plan," as amended, in accordance therewith, being an amendment to the 16 following Plan element:

Map Amendment PCM201704, which relates to the Future Land Use Map.

17 18 19

20

### Section 4. Map Amendment.

The Ordinance does hereby adopt the following portion of the text attached hereto as Exhibit "A," and made a part hereof, as an amendment to the Tallahassee-Leon County 2030 Comprehensive Plan, as amended, and does hereby amend "The Tallahassee-Leon County 2030 Comprehensive Plan," as amended, in accordance therewith, being an amendment to the following Plan element:

26

Map Amendment PCM201707, which relates to the Future Land Use Map.

27

1

### Section 5. Applicability and Effect.

2 The applicability and effect of this update to the 2030 Comprehensive Plan shall be as 3 provided by the Community Planning Act, Sections 163.3161 through 163.3215, Florida Statutes, and this Ordinance, and shall apply to all properties under the jurisdiction of Leon 4 County. 5

6

## Section 6. Conflict with Other Ordinances and Codes.

7 All ordinances or parts of ordinances of the Code of Laws of Leon County, Florida, in conflict with the provisions of this Ordinance are hereby repealed to the extent of such conflict. 8

9 Section 7. Severability.

If any provision or portion of this Ordinance is declared by any court of competent 10 jurisdiction to be void, unconstitutional, or unenforceable, then all remaining provisions and 11 portions of this Ordinance shall remain in full force and effect. 12

### Section 8. Copy on File. 13

To make the Tallahassee-Leon County 2030 Comprehensive Plan available to the public, 14 a certified copy of the enacting ordinance, as well as certified copies of the Tallahassee-Leon 15 County 2030 Comprehensive Plan and these updates thereto, shall also be located in the 16 Tallahassee-Leon County Planning Department. The Planning Director shall also make copies 17 18 available to the public for a reasonable publication charge.

Section 9. Effective Date. 19

20

The effective date of this Plan update shall be according to law and the applicable statutes and regulations pertaining thereto. 21

22

DULY PASSED AND ADOPTED BY the Board of County Commissioners of Leon County, Florida, this 23rd day of May, 2017. LEON COUNTY, FLORIDA BY: JOHN E. DAILEY, CHAIRMAN BOARD OF COUNTY COMMISSIONERS ATTESTED BY: GWENDOLYN MARSHALL, CLERK OF THE COURT AND COMPTROLLER BY CLERK 

APPROVED AS TO FORM: COUNTY ATTORNEY'S OFFICE LEON COUNTY, FLORIDA 

BY: 

- HERBERT W.A. THIELE, ESQ.
- COUNTY ATTORNEY

### Exhibit A

